

## **Disclaimers**



#### FORWARD-LOOKING INFORMATION

This presentation contains "forward-looking information" within the meaning of applicable Canadian securities legislation. All statements, other than statements of historical fact, included herein are forward-looking information. Generally, forward-looking information may be identified by the use of forward-looking terminology such as "plans", "expects" or "does not expect", "proposed", "is expected", "budgets", "scheduled", "estimates", "forecasts", "intends", "anticipates" or "does not anticipate", or "believes", or variations of such words and phrases, or by the use of words or phrases which state that certain actions, events or results may, could, would, or might occur or be achieved. There can be no assurance that such forwardlooking information will prove to be accurate, and actual results and future events could differ materially from those anticipated in such forward-looking information. This forward-looking information reflects Angel Wing Metals' current beliefs and is based on information currently available to Angel Wing Metals and on assumptions the Company believes are reasonable. Forward-looking information is subject to known and unknown risks, uncertainties and other factors that may cause the actual results, level of activity, performance or achievements of Angel Wing Metals to be materially different from those expressed or implied by such forward-looking information. Such risks and other factors may include, but are not limited to: general business, economic, competitive, political and social uncertainties; general capital market conditions and market prices for securities; delay or failure to receive board or regulatory approvals; the actual results of future operations; competition; changes in legislation, including environmental legislation, affecting Angel Wing Metals; the timing and availability of external financing on acceptable terms; and lack of qualified, skilled labour or loss of key individuals. A description of additional assumptions used to develop such forwardlooking information and a description of additional risk factors that may cause actual results to differ materially from forward-looking information can be found in Huntington's disclosure documents on the SEDAR website at www.sedar.com. Although Angel Wing Metals has attempted to identify important factors that could cause actual results to differ materially from those contained in forward-looking information, there may be other factors that cause results not to be as anticipated, estimated or intended. Readers are cautioned that the foregoing list of factors is not exhaustive. Readers are further cautioned not to place undue reliance on forward-looking information as there can be no assurance that the plans, intentions or expectations upon which they are placed will occur. Forward-looking information contained in this news release is expressly qualified by this cautionary statement. The forward-looking information contained in this news release represents the expectations of Angel Wing Metals as of the date of this news release and, accordingly, is subject to change after such date. However, Angel Wing Metals expressly disclaims any intention or obligation to update or revise any forward-looking information, whether as a result of new information, future events or otherwise, except as expressly required by applicable securities law.

#### RELIANCE ON THIRD PARTY INFORMATION

Where the Company has relied on information from third parties, while it has endeavoured to ensure that such information is correct and if published by third parties was published by sources believed to be reliable in terms of its factual nature, however, there can be no assurance that such information is accurate, reliable or complete.

#### **QUALIFIED PERSONS**

The technical contents of this presentation for the El Grande Project have been reviewed and approved by Craig Bow; the technical contents of this presentation for the Quartz Lake and Winora Projects have been reviewed and approved by Bruce Durham, all are a consultants to the Company and are Qualified Person as defined by Canadian Securities Administrators National Instrument 43-101 "Standards of Disclosure for Mineral Projects".

#### LINKS FROM THE WEBSITE

This website may contain links to third party websites that are not owned or controlled by Angel Wing Metals. Angel Wing Metals has no control over, and assumes no responsibility for, the information, data, opinions, advice, statements, content, privacy policies, or practices of any third-party websites, and you access and use these websites solely at your own risk. Accordingly, we encourage you to be aware when you leave the website and to read the terms and conditions of use for each other website that you visit.

# **Angel Wing Metals Inc.**

**INVESTMENT HIGHLIGHTS** 

### **Established Mining Jurisdictions**

Mexico and Canada are both well-known and established mining jurisdictions with long histories of discovery and foreign operations

#### **District Potential**

El Grande Project located in prolific Sierra Madre Occidental goldsilver belt

Ontario projects located in and near world-class Red Lake District and proximal to large scale mines/deposits

### **Exploration Upside**

Entire portfolio of assets are under explored – El Grande undrilled Expansive land packages demonstrating significant mineralization

### **Strong Leadership**

Management and Board highly experienced in exploration work, financing and advancing precious metals assets

### **Fully Funded**

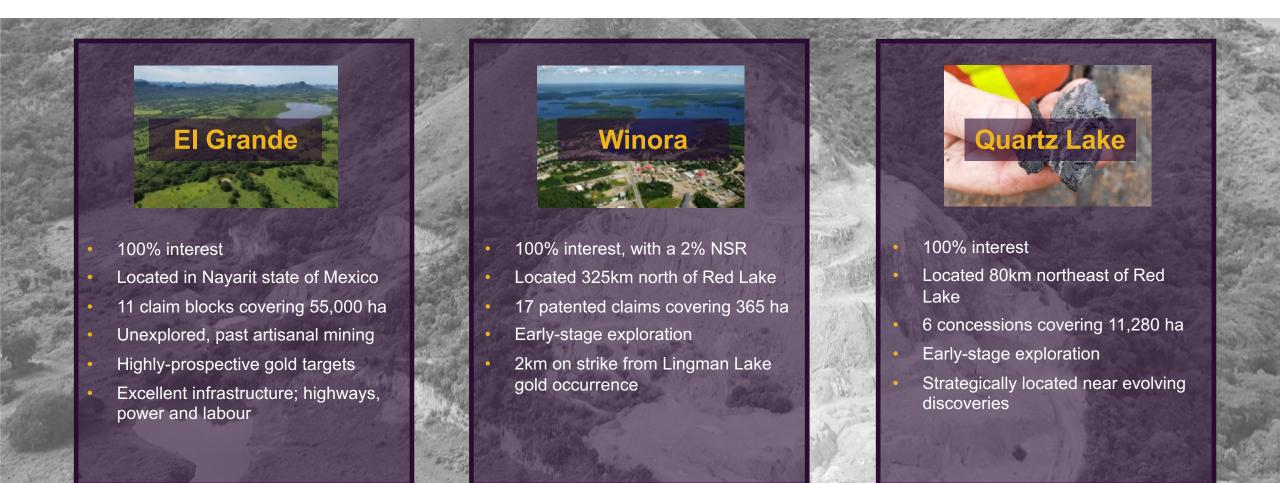
Strong cash position to carry out exploration work at all three projects



# **Strong Portfolio of Exploration Assets**







# El Grande – District & Regional Potential

NAYARIT. MEXICO



### **Mexico**

- Rich history of mining
- Well defined mining laws
- Excellent infrastructure
- Skilled and available labour
- US\$13.5B of minerals produced in 2020<sup>41</sup>
- Ranked 4<sup>th</sup> in world for foreign direct investment in mining (US\$5.47B in 2019)<sup>(2)</sup>

## Sierra Madre Occidental (SMO) Gold-Silver Belt

- 700-1000km long belt from northern state of Sonora to Nayarit
- Geologically prospective for gold, silver and base metals
- Hosts numerous large scale precious metals mines and deposits



## **El Grande Project Overview**

PRECIOUS METALS ASSET



Located in Nayarit state of Mexico, 250km north of Guadalajara

District Scale Property – 11 claim blocks covering 55,000 ha

Located on prolific Sierra Madre Occidental ("SMO") gold-silver belt

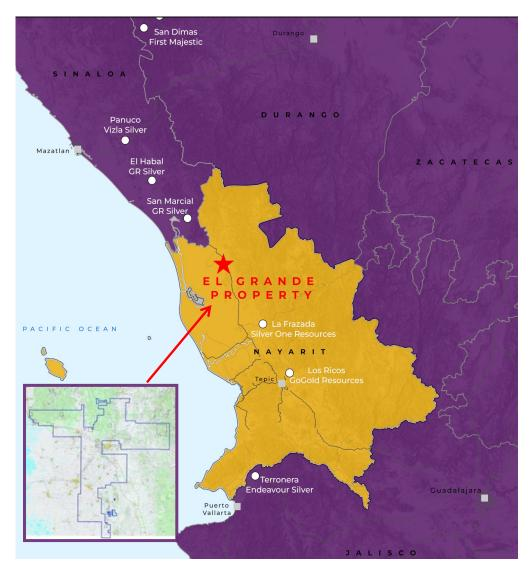
Project is unexplored with history of artisanal mining

On trend with major precious metal mines and deposits Magistral de Oro (Tarachi Gold Corp.), El Gallo (McEwan Mining Inc.), Panuco (Vizsla Silver Corp), San Dimas (Wheaton Precious Metals Corp)

Widespread evidence of gold provides a unique first mover advantage

Five high priority mineral occurrences have been identified to date for immediate exploration follow-up and drilling

Excellent infrastructure: near major highway, road access, power, rail service, labour, and a nearby port



# **El Grande Project Key Prospects**





Hosts a collection of under-explored mineral occurrences representing a wide range of potential deposit types.

Bulk tonnage, epithermal-style oxide gold occurrences (disseminated and veinlet mineralization):

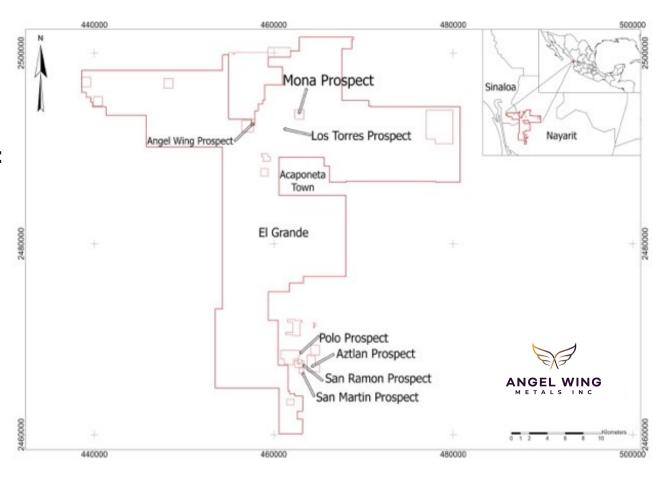
- Aztlan B and Los Gallos
- Dolorosa
- San Ramon
- San Martin

High-grade, epithermal gold plus silver and silver plus gold vein system (distinct mineable veins):

Los Torres

Iron-oxide, copper-gold (IOGG) targets:

Angel Wing



# **El Grande Project Exploration**

2022 PLANNED WORK PROGRAM



### **Program Execution**

Target definition consisting of:

- 1) Geological mapping and sampling
- 2) Geochemical analysis of soils
- 3) Geophysics (IP and possibly Electro-Magnetic surveys)

Investigate exploration methods and techniques to assess the exploration potential of the vast areas of the property to **locate additional targets** 

**Drill program planned for Q4 2022** - application submitted to the Secretariat of Environment and Natural (SEMARNAT)



# **El Grande Project South Sector**

### PRIORITY TARGETS SOUTH OF THE ACAPONETA RIVER



#### El Tule Basin

- Basin rimmed on three sides by prominent topographic volcanic ridges of the SMO's lower volcanic sequence rocks
- Hosts numerous mineralized target areas that largely share a similar set of geological and geochemical characteristics
- Gold and silver mineralization hosted in strongly clay and iron oxide altered sheared and brecciated felsic volcanic rocks with zones of quartz veins and veinlets

#### **Aztlan B and Los Gallos**

 1500 m x 300 m soil anomaly was defined on the east side of El Tule Basin, remains under explored and drilled

#### **Dolorosa**

- Gold mineralization on Dolorosa and contiguous San Martin and San Ramon claims share similar geological characteristics to historical nearby El Polo mine
- Hosts a 10 m X 30 m pit with numerous satellite prospects, and hosts strongly altered and sheared volcanic rock with quartz veinlets











# **El Grande Project North Sector**

#### PRIORITY TARGETS NORTH OF THE ACAPONETA RIVER



### **Angel Wing**

- Hosts a shallow shaft, with gold-copper-silver mineralization present in a zone of brecciation, including bladed "wing" shaped amethystine crystal clusters
- 30 m to 40 m-wide trench exposes a 10 m-thick quartz vein breccia containing large gossanous clots of massive chalcopyrite and bornite, as well as copper sulphates and specular hematite

### **Los Torres Epithermal Vein**

- Undrilled, 4-6km long, 10 m to 40 m wide epithermal quartz vein trend
- Quartz displays barnacle-like textures ("Rollados") suggestive of formation in a near-surface hot spring environment
- Quartz textures suggest bonanza gold grades may lie at depth



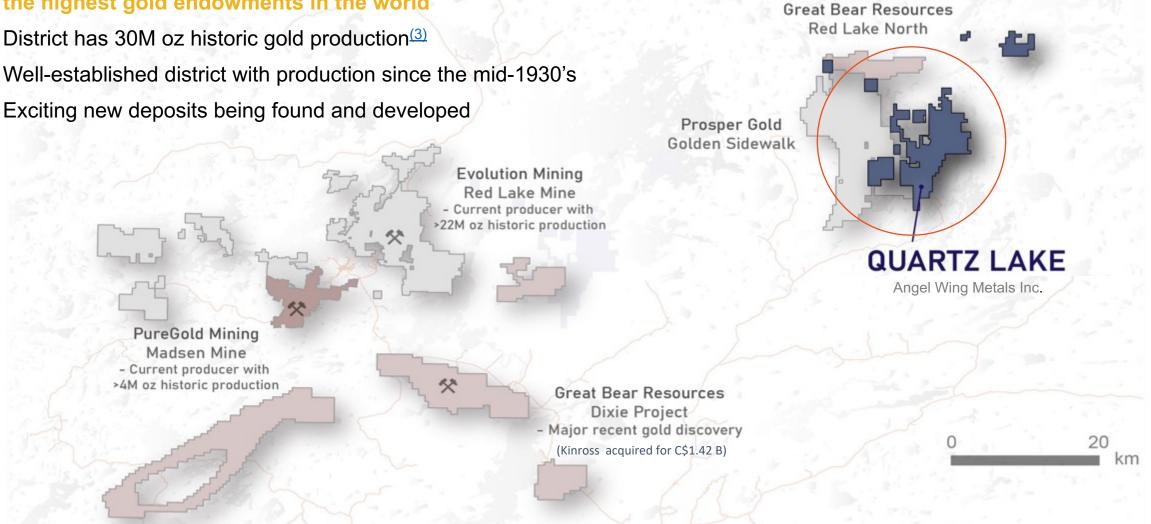


# **Red Lake Mining District**



The Red Lake Mining District is renowned for having one of the highest gold endowments in the world

District has 30M oz historic gold production (3)



# **Quartz Lake Project**

#### STRATEGIC ASSET LOCATED NEAR EVOLVING DISCOVERIES



- Early-stage exploration project
- •Includes 6 concessions covering 11,280 ha
- Located 80 km northeast of prolific Red Lake District
- Benefits from significant infrastructure of region
- •29 mineral showings identified by the Ontario Geological Survey\*

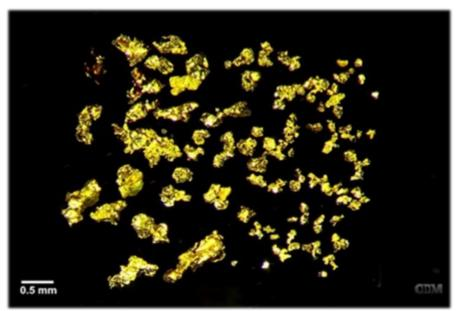
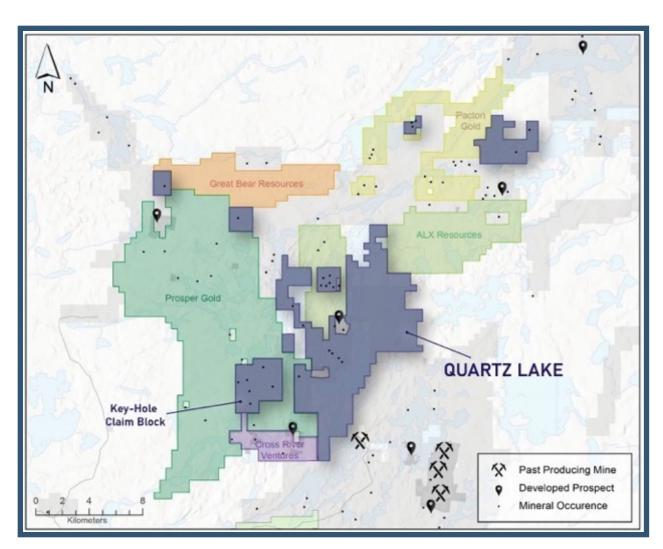


Photo micrograph of pristine gold grains



<sup>\*</sup> Gold Occurrences, Prospects and Deposits of the Red Lake Area (1987); Ontario Geological Survey, Open File Report 5558, by Durocher, Marcel E., Burchell, Paul and Andrews, Anthony J.

# **Quartz Lake's Strategic Location**

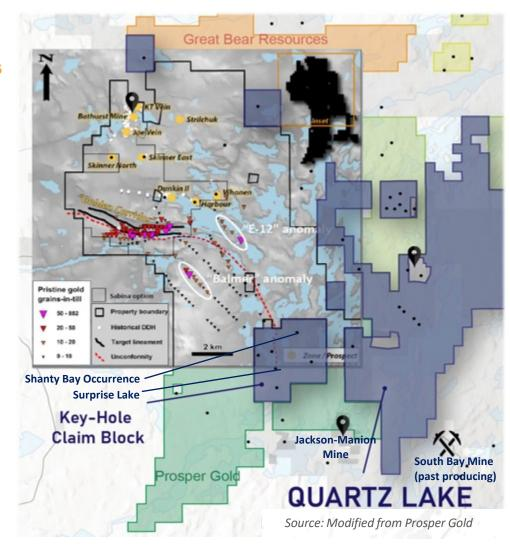
ADJACENT TO SIGNIFICANT DISCOVERIES



From 2020 to date, Prosper Gold has reported numerous samples with abundant, pristine, gold grains and high-counts per sample.

### **Prosper Gold's exploration result shows:**

- A 3,000 m x 500 m corridor of gold-in-till samples that trends into the "E-12" and the "Balmer" gold-in-till anomalies
- An interpretation of the gold-in-till dispersion along the projection and the Balmer-Confederation unconformity trends onto the Angel Wing Metals Key-Hole claim block,
- Prosper has located possible bed rock sources for the gold-in-till samples, reporting channel sampling results that returned up to 32.6 g/t gold over 2.0 m<sup>(4)</sup>
- The Prosper gold-in-till anomalies follow the projected location of the unconformity southward onto the Angel Wing Metals Key-Hole claim block



# **Winora Project**

STRATEGICALLY LOCATED ASSET



### **Overview**

- Located 325 km north of Red Lake, Ontario
- Includes 17 patented mineral claims
- 2km along strike from past producing Lingman Lake gold occurrance
- Indication that mineralization at Signature Resources' Lingman Lake deposit continues on to Winora land package
- Adjacent Signature Resources to update NI 43-101
   Mineral Resource Estimate in Q4 2022
- All-season roads and power lines are under construction and will pass near Lingman Lake on the way to Red Sucker Lake, Manitoba

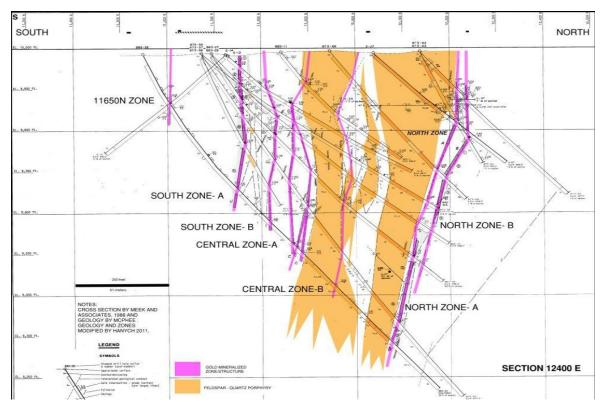


# **Proximity & Similarity to Lingman Lake Deposit**

#### SIGNIFICANT PARALLELS



- The high-grade Lingman Lake gold mineralization is hosted in multiple quartz veins and remains open to the east toward the Winora property and at depth
- The Winora property is approximately 500 m from the eastern edge of defined gold mineralization of the Lingman Lake gold deposit
- Information suggesting that a compilation of historic drill holes is approximately 100 m from the common boundary
- 2022 drilling targeted the extension of the high-grade gold bearing quartz veins in both the hanging-wall and footwall of a series of east-west trending feldspar



Orange depicts quartz feldspar porphyry intrusive rocks and purple indicates zones of gold-bearing quartz veins.

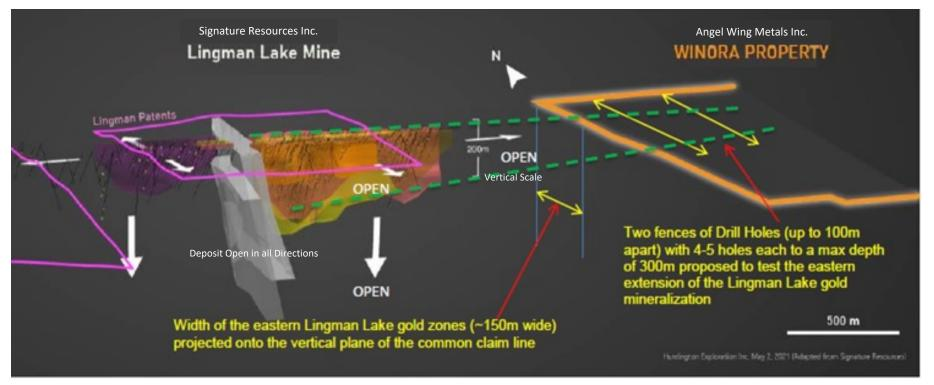
Source: Signature Resources Ltd. NI 43-101 Report 2020-01.

# **Winora Project Exploration**

#### PLANNED WORK PROGRAM



- Signature drill tested Lingman Lake property to 280 m with data released suggests, min widths of 150 m,
   mineralization remains open in all directions and the interpretation of an extension onto the Winora Property
- An 1,800 m diamond drill program to include a fence of drill holes along the western claim boundary adjacent to Signature's Lingman Lake gold deposit has been completed



# Leadership



## Management

### **Bryan Wilson**

President, CEO & Director

- Over 37 years of experience in the mining exploration and development business in varying geographies
- Previously with major companies like Falconbridge, Shell Canada Resources, and Centerra Gold
- Pivotal in the early exploration and development of the East Kemptville Tin Deposit (Nova Scotia), the Magino Gold Mine (Wawa, Ontario), and the Oksut Gold Mine (Turkey)
- 12 years experience in the financial services sector

### **Remantra Sheopaul**

Chief Financial Officer

- Presently works with Marrelli Support Services providing CFO, accounting, regulatory, compliance and management advisory services to Canadian issuers
- Regularly involved in multiple areas of disclosure and compliance matters
- Has a focus on building strong relationships with clients to understand and anticipate their needs

#### **Carmen Diges**

Corporate Secretary

- Over 25 years in private practice as a partner or principal of various law firms based in Toronto
- Holds a CFA Charter, a Master of Laws (Tax) from Osgoode Hall Law School, a Bachelor of Laws from Dalhousie Law School, as well as a Bachelor of Arts from the University of Toronto

### Board

#### Marc Sontrop CFA, MBA

Independent Director

- President and CCO of Interward Asset Management
- +20 years of diverse capital markets experience with private and public investments across multiple sectors including resources
- Experience includes sell side equity research (BMO Capital Markets), banking (Scotia Capital), private equity and real estate.

#### Mark Santarossa CPA, CA, MBA

Independent Director

- · Nearly 20 years of mining experience
- Currently VP, Corporate Development at Aurion Resources Ltd.
- Deep capital markets experience, with an extensive list of institutional buy-side and corporate relationships
- Previously the President of NewOrigin Gold Corp. and CFO and Vice President of Corporate Development for GT Gold Corp.

#### Alexandria Marcotte P.GEO.

Independent Director

- · VP, Project Coordination for Osisko Mining Inc.
- Previously Director of Exploration for California Gold Mining, and Project Geologist for Klondike Gold Corporation, Canadian Zinc Corporation and Messina Minerals
- Member of the Association of Professional Geoscientists of Ontario and the Corporate Social Responsibility Committee, PDAC

#### Frank Busch

Independent Director

- CEO of NationFund and a published author and past recipient of the Burt Award for First Nations, Metis and Inuit Literature
- Member of Nisichawayasihk Cree Nation in northern Manitoba
- Holds a Bachelor's degree in Indigenous Studies from the University of Manitoba

### Advisors

#### **Cal Everett**

Advisor to the Board

- A geologist with more than 14 years of surface and underground exploration experience
- · Currently President & CEO of Liberty Gold Corp.
- Spent 12 years with BMO Nesbitt Burns focused on resource equities, and seven years with PI Financial Corp.
- Holds a Bachelor of Science degree in Economic Geology from the University of New Brunswick.

#### **Bruce Pate**

Advisor to the Board

- Founder of Pate Capital Partners LP, investing in publicly traded companies mainly in the energy- and resourcerelated sector
- Spent over 20 years at Morgan Stanley & Co. as a principal of the firm, where he managed fixed income and equity portfolios
- Served on the Board of Directors of ClearSign, where he was Chairman of the Governance/Nomination committee and sat on the Audit and Compensation Committees.

### Katherine Pryde CPA, CMA, MBA

Investor Relations

- Over 12 years experience implementing strategic investor relations and communications plans for public issuers
- Previously worked with Victoria Gold Corp, Gabriel Resources Ltd., Continental Gold Inc., Ascendant Resources Inc. and Red Cloud Financial Services Inc.

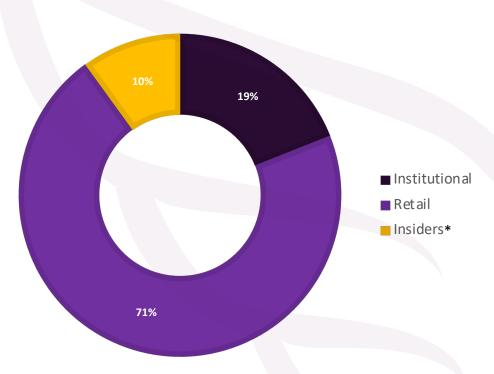
# **Capital Structure**

### WELL-CAPITALIZED WITH STRONG SHAREHOLDER SUPPORT



Share Price	CAD\$0.10
Shares Outstanding	95.3M
Cash and Short-Term Investments As at June 30, 2022	CAD\$5M
Market Capital	<b>CAD\$9.5M</b>
Outstanding Warrants (\$0.05 - \$0.40)	31M
Outstanding Options (\$0.24 - \$0.31)	7.55M
Institutional Shareholders	19%
Directors & Management	~10%





<sup>\*</sup> Fully Diluted - New Management and Board as of April 2021

# **Investment Opportunity**

ANGEL WING METALS



Operating in well-known and established mining jurisdictions

District potential: assets located in prolific Sierra Madre Occidental Belt, Red Lake and Lingman Lake Districts

**Exploration upside** with diversified portfolio of underexplored assets

**Experienced management** team and Board focused on maximizing shareholder value

Strong balance sheet, well-financed for aggressive exploration on all three projects

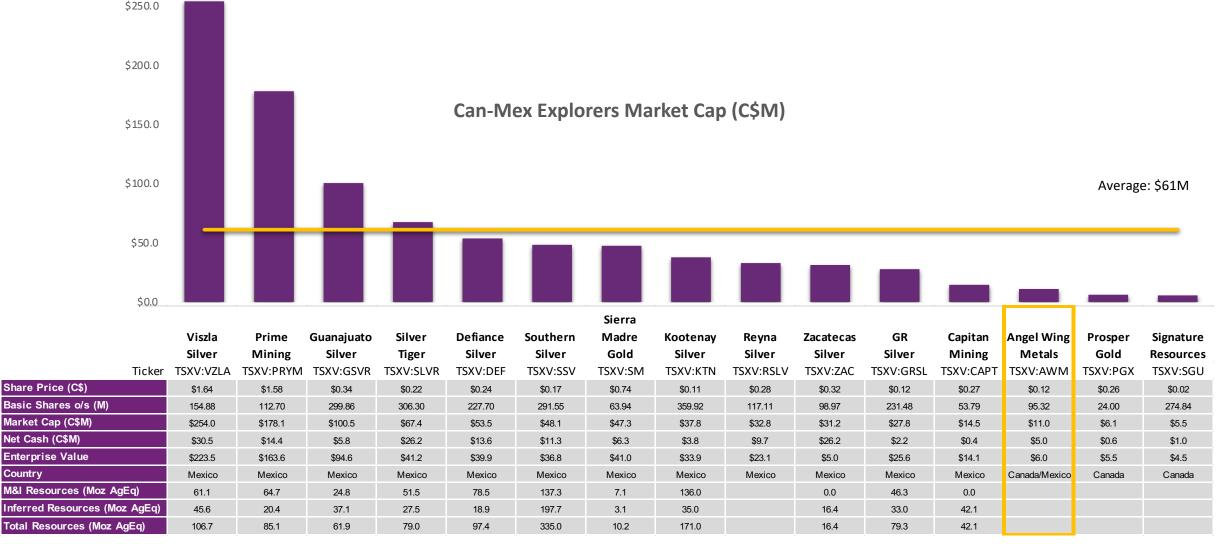




# **Comparable Precious Metal Explorers**



### MEXICO AND CANADIAN EXPLORERS



Source: S&P Market Intelligence and company files, data as at Sept 7, 2022

# El Tule Lagoon Prospect – Aztlan B Claim





TSXV:AWM I www.angelwingmetals.com

### **APPENDIX**

# **El Tule Graben**

**BRECCIATION STYLES** 





Examples of various Styles of brecciation in the regional country rock and Mineralization within the El Tule Graben



82 Richmond Street East, Suite 1000 Toronto, ON M5C 1P1 Canada



@angelwingmetals



@Angel Wing Metals Inc.

Bryan Wilson
President, CEO & Director

E: bwilson@angelwingmetals.com

Katherine Pryde Investor Relations

E: katherine@angelwingmetals.com